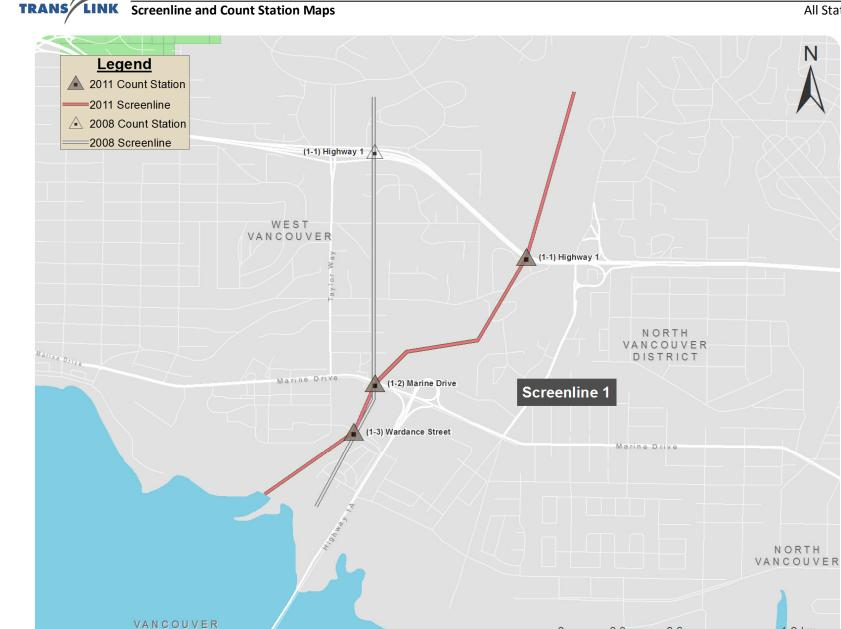


APPENDIX B: SCREENLINE SURVEY STATION LOCATIONS

The following maps detail the location of screenlines and count stations for the 2011 Metro Vancouver Regional Screenline Survey. Maps also include realigned screenlines and stations from the 2008 Regional Screenline Survey.

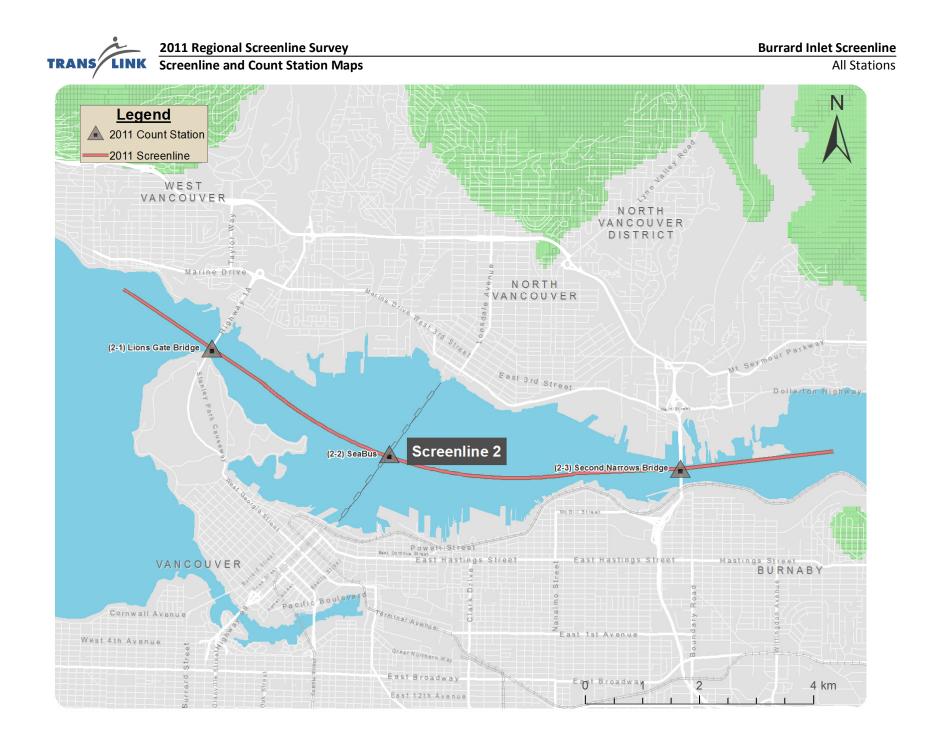


0

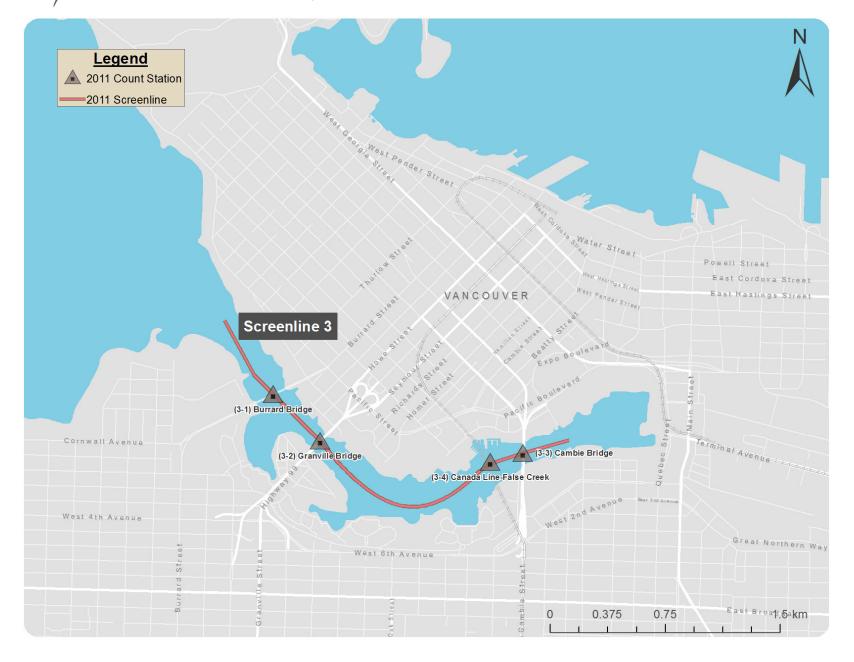
0.3


0.6

1.2 km

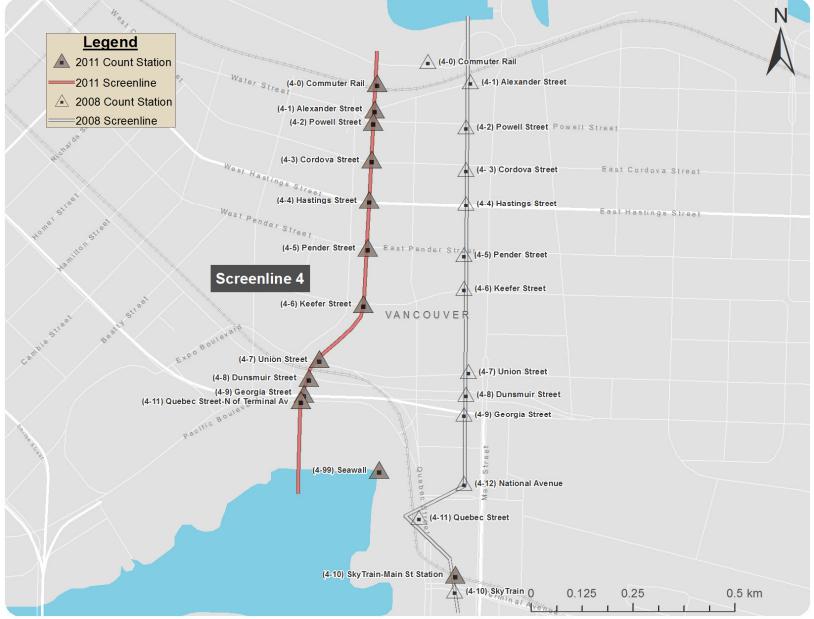


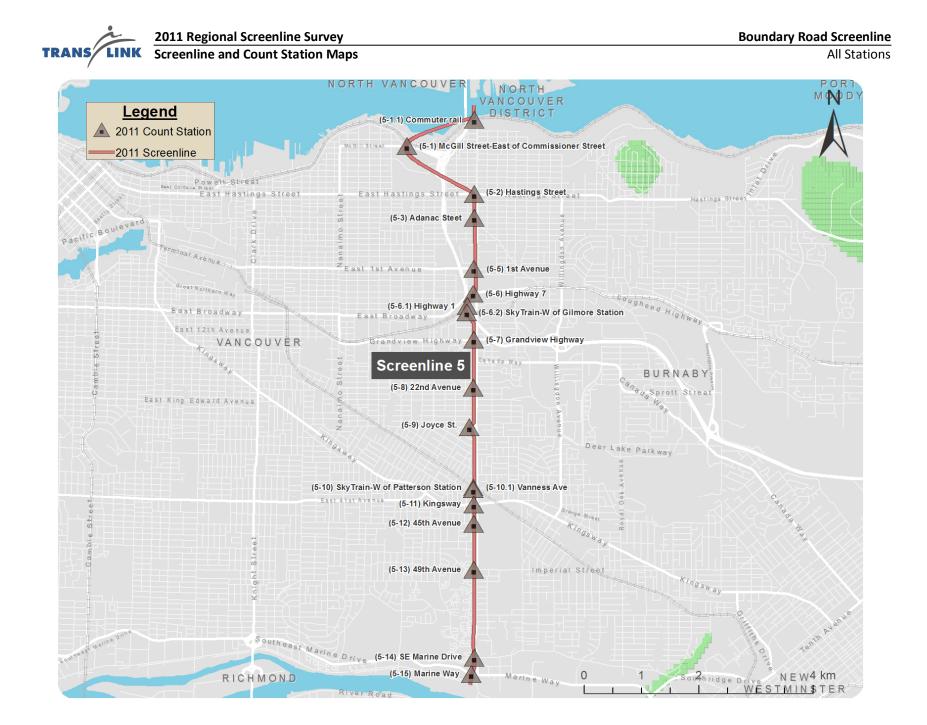
TRANS LINK Screenline and Count Station Maps

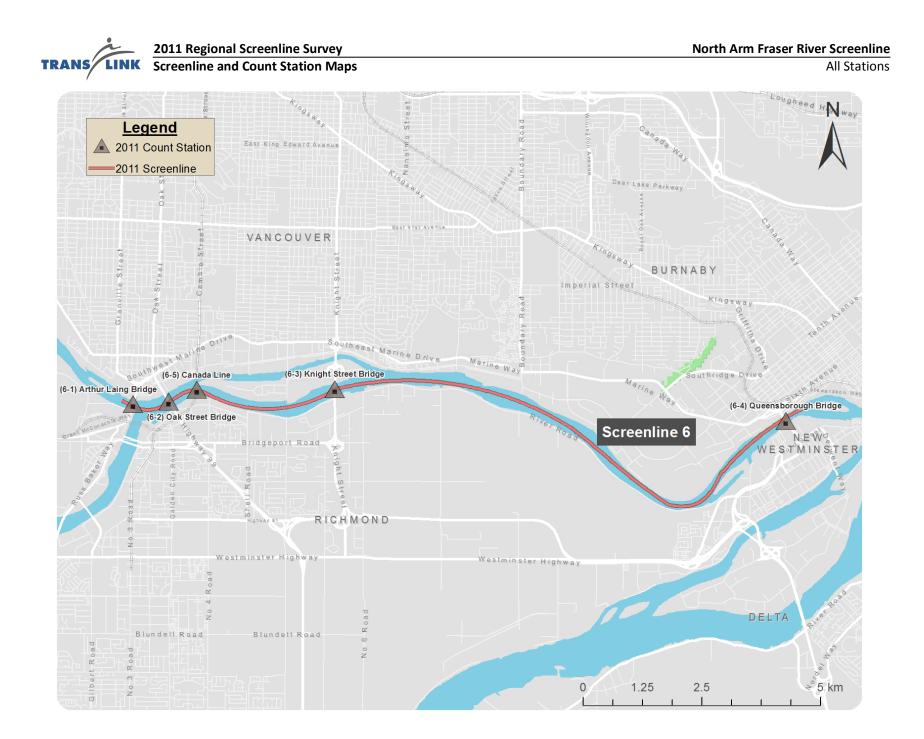


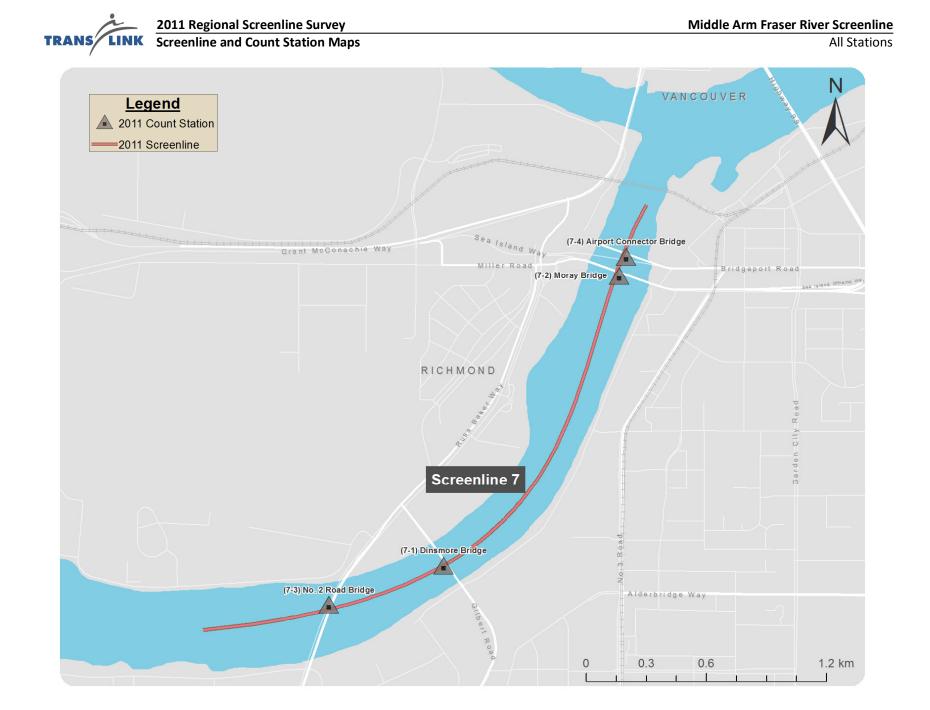


All Stations



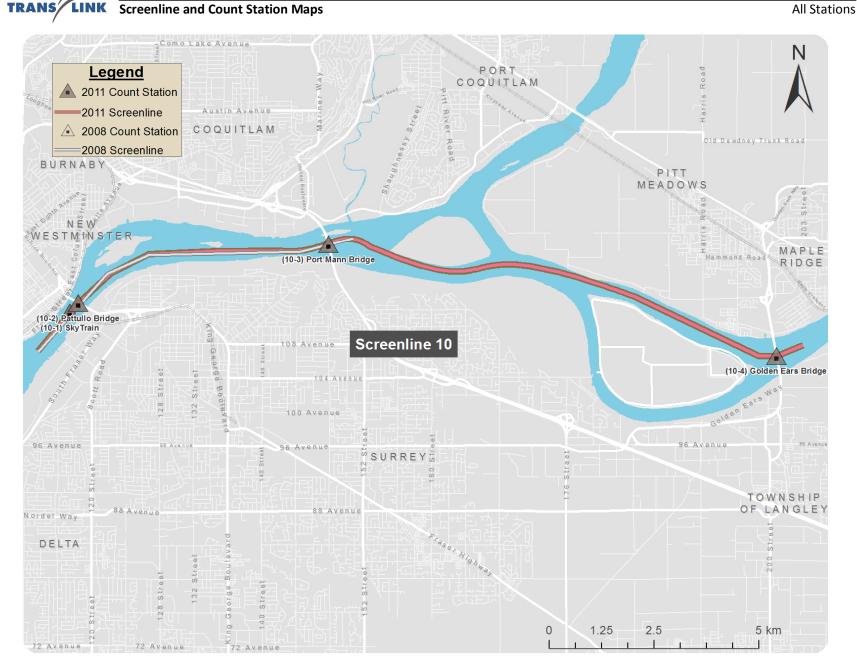


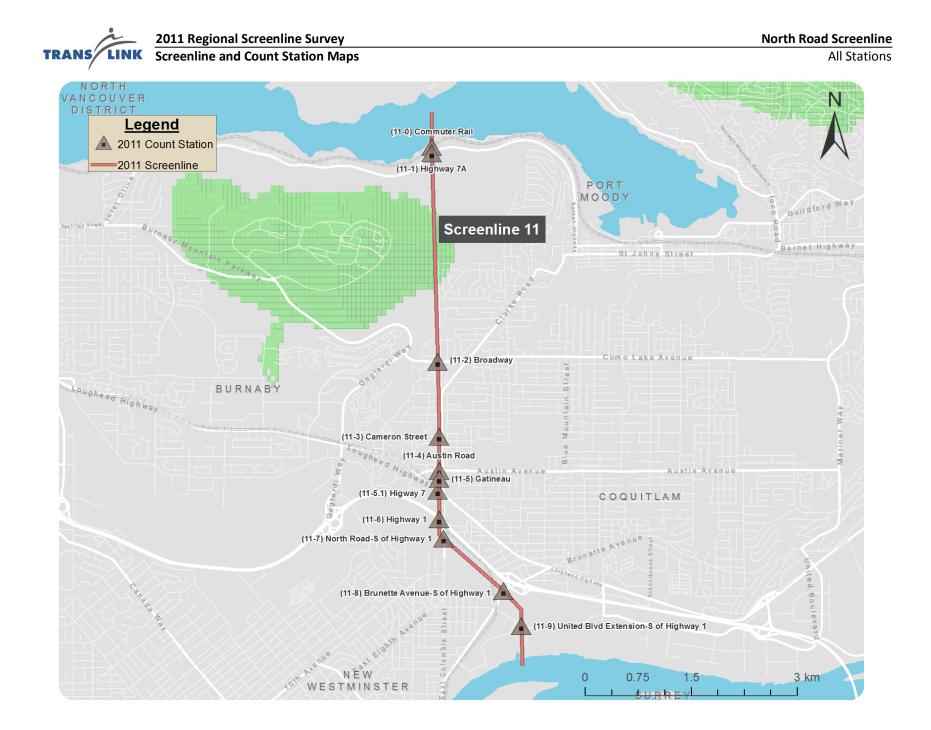






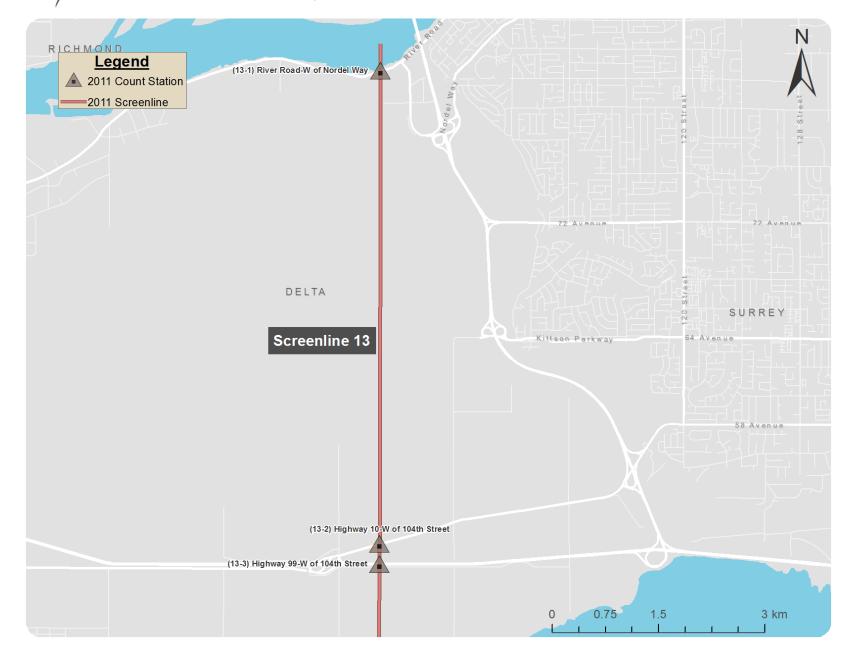




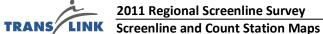




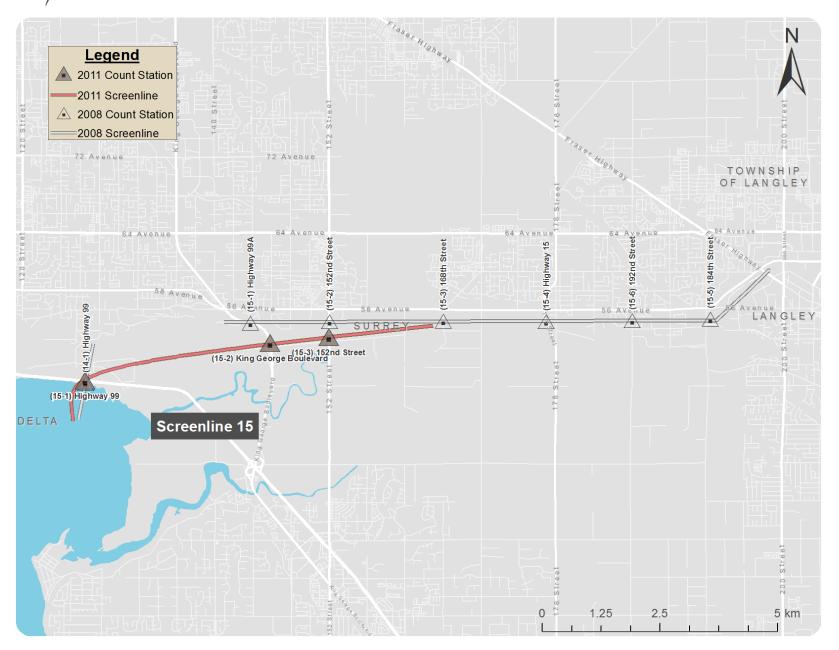
LINK 2011 Regional Screenline Survey Screenline and Count Station Maps



TRANS



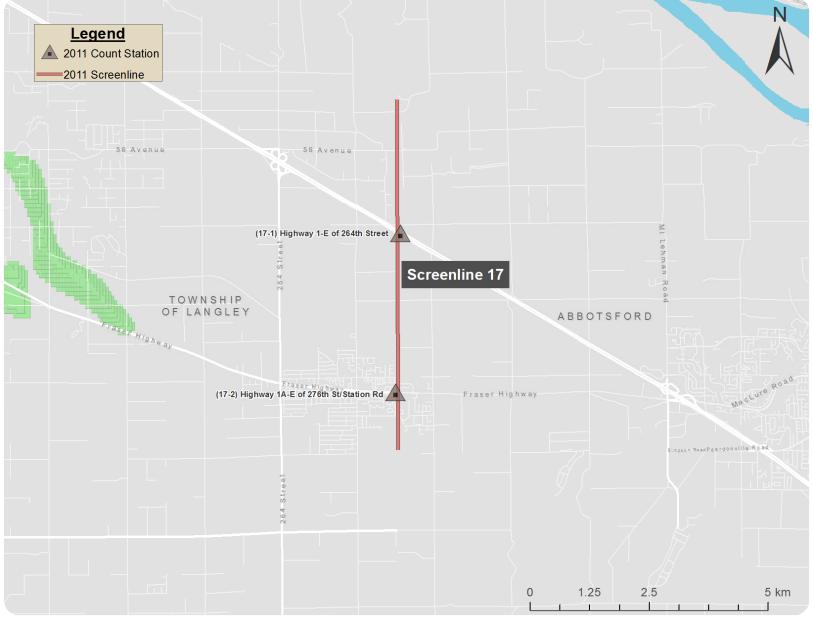
All Stations





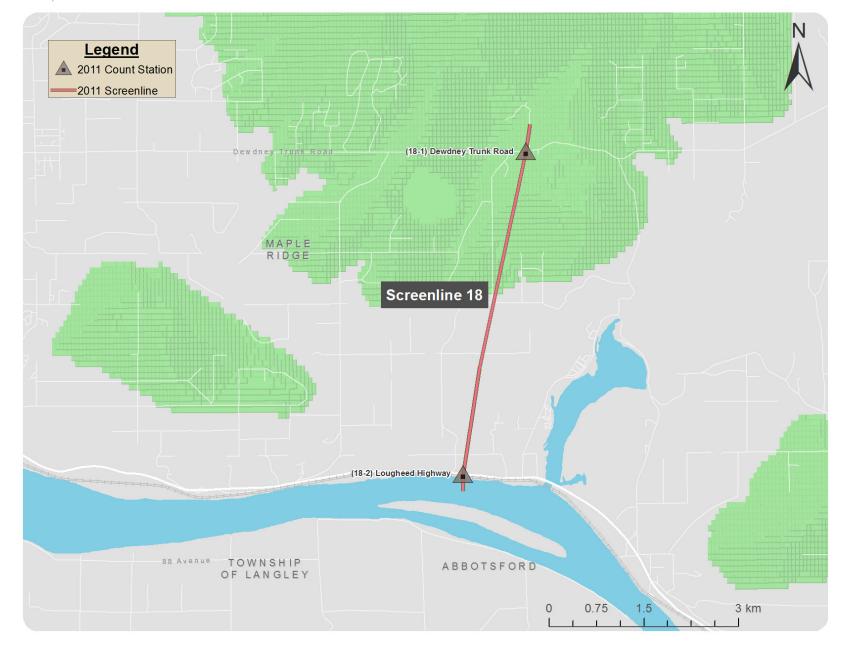


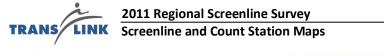
All Stations

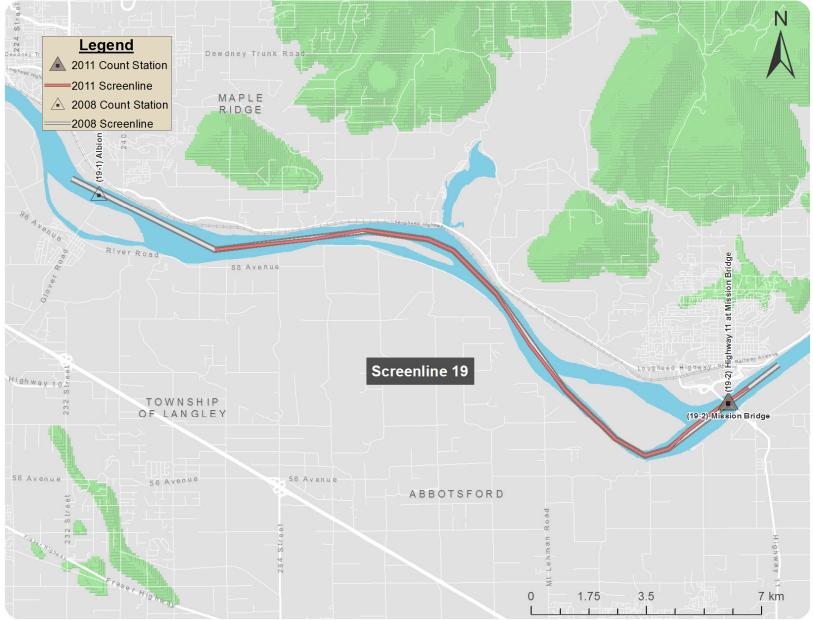


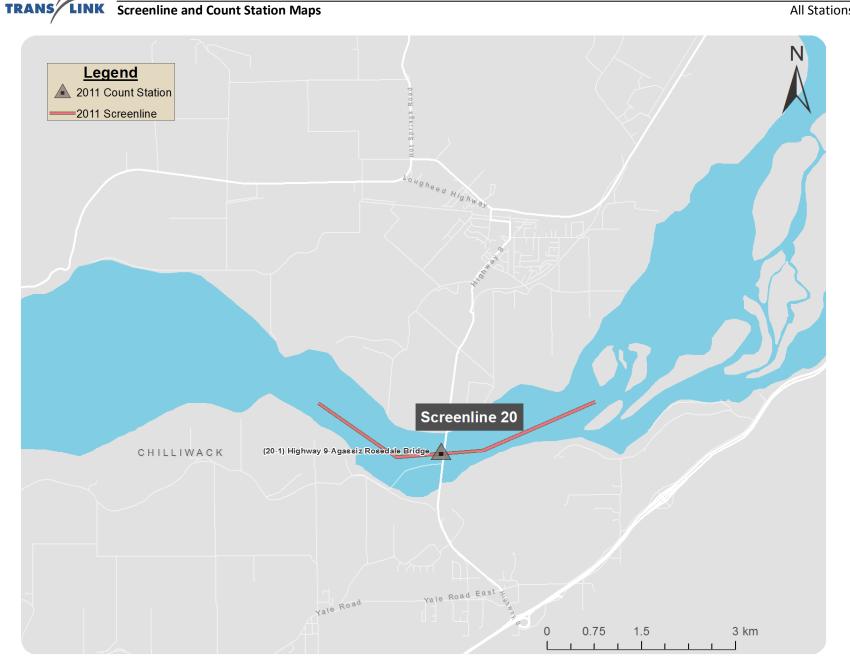


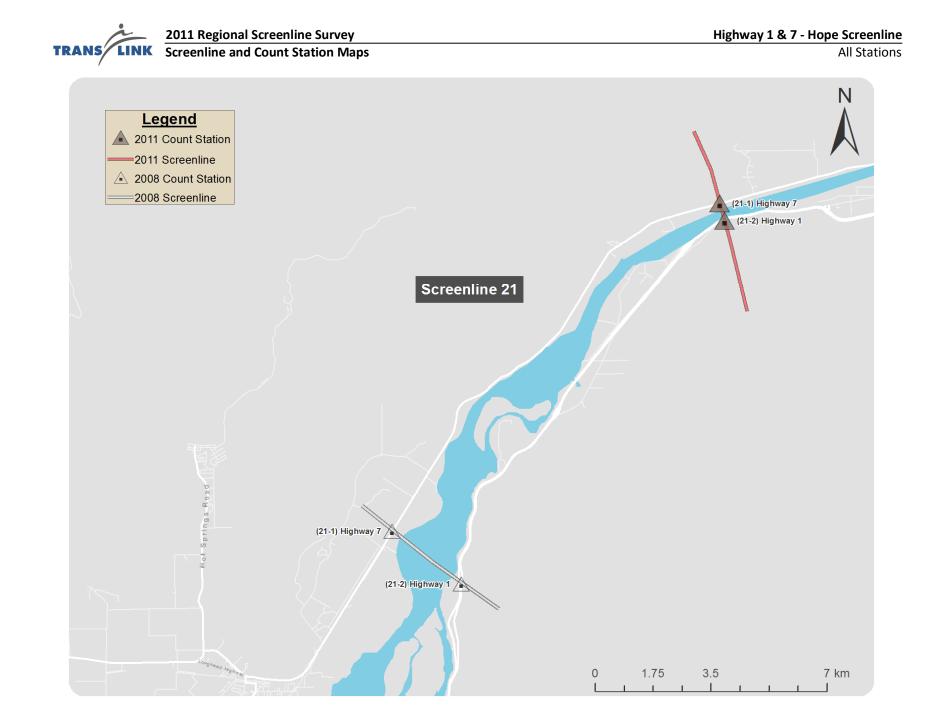
LINK Screenline and Count Station Maps

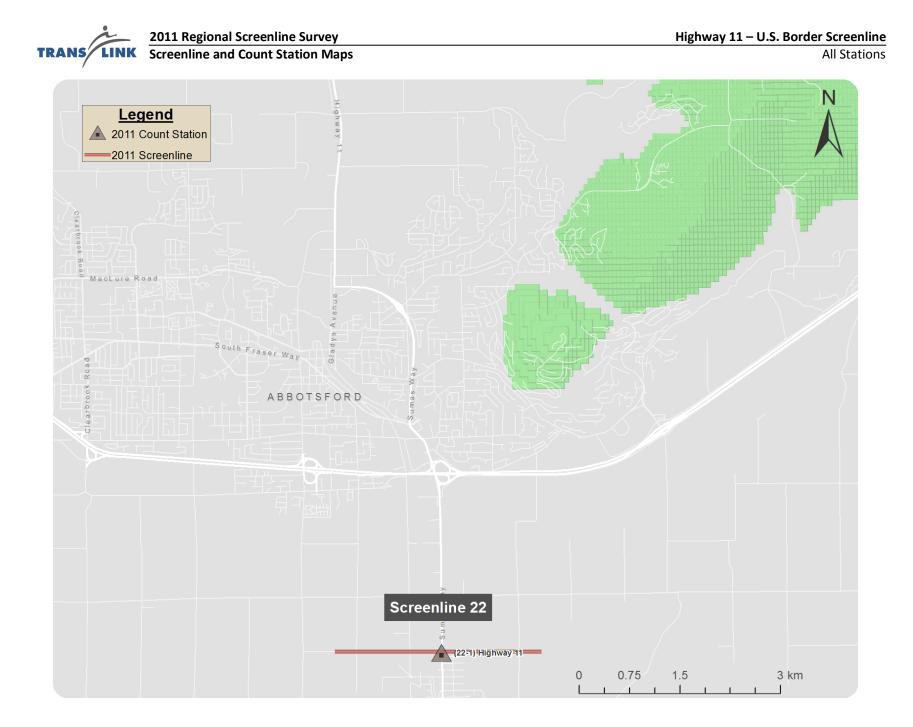








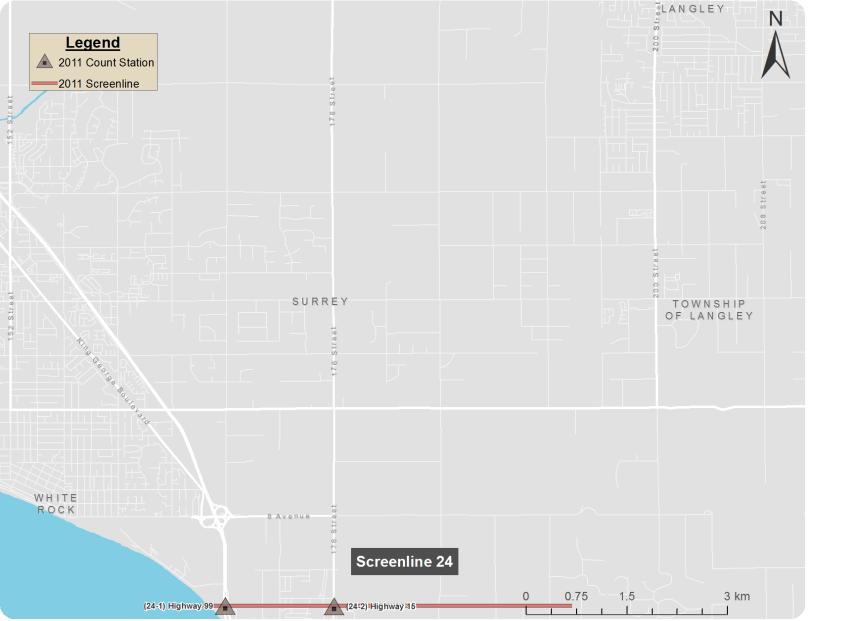








2011 Regional Screenline Survey Screenline and Count Station Maps



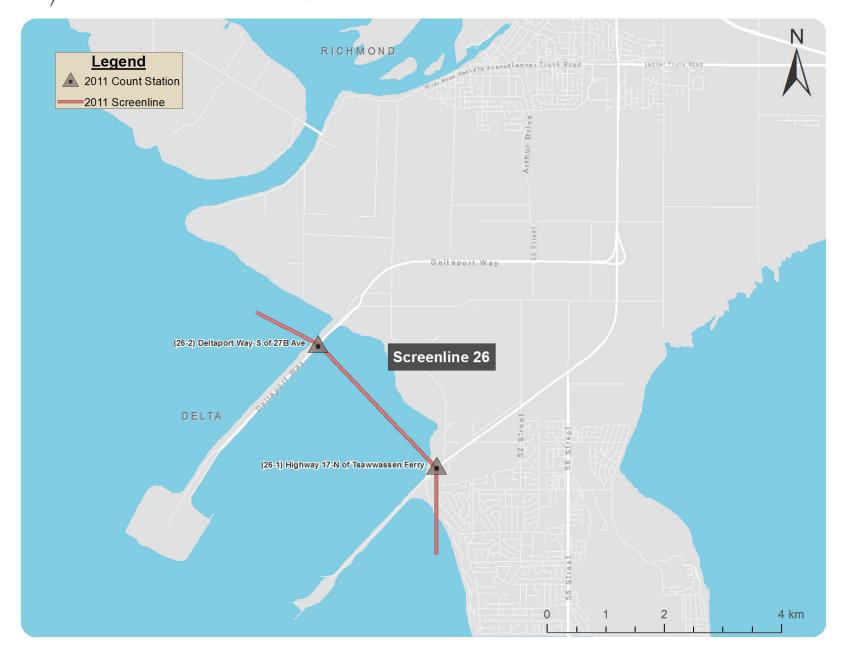
LINK Screenline and Count Station Maps

RICHMOND Legend Ladner Trunk Road A 2011 Count Station 2011 Screenline DELTA Deltaport Way Screenline 25 (25-1) Point Roberts Road 4 km

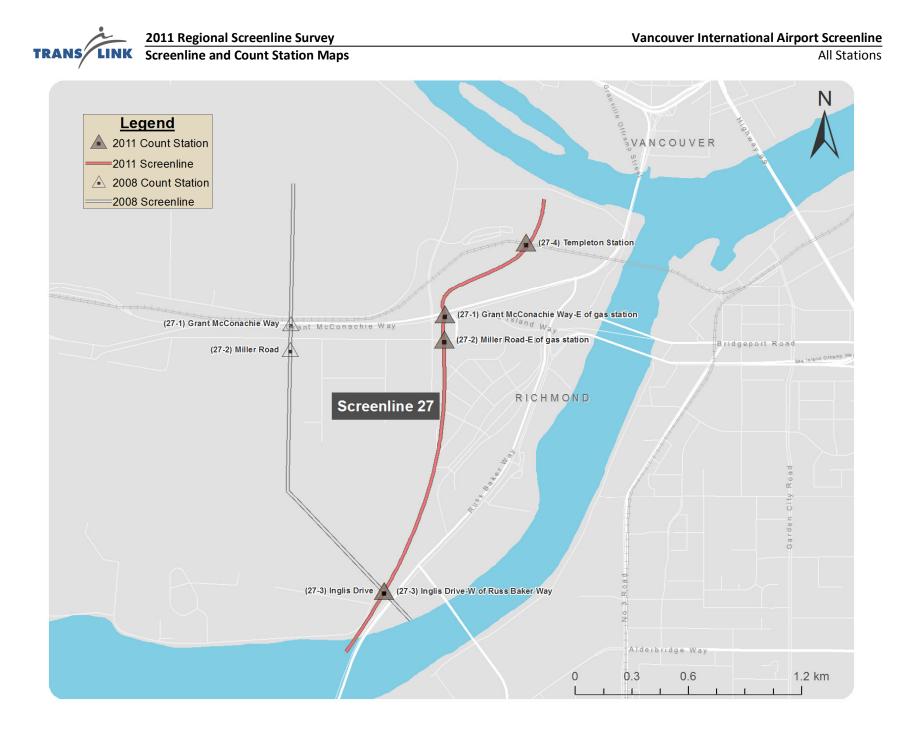
TRANS

LINK Screenline and Count Station Maps

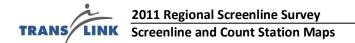
All Stations

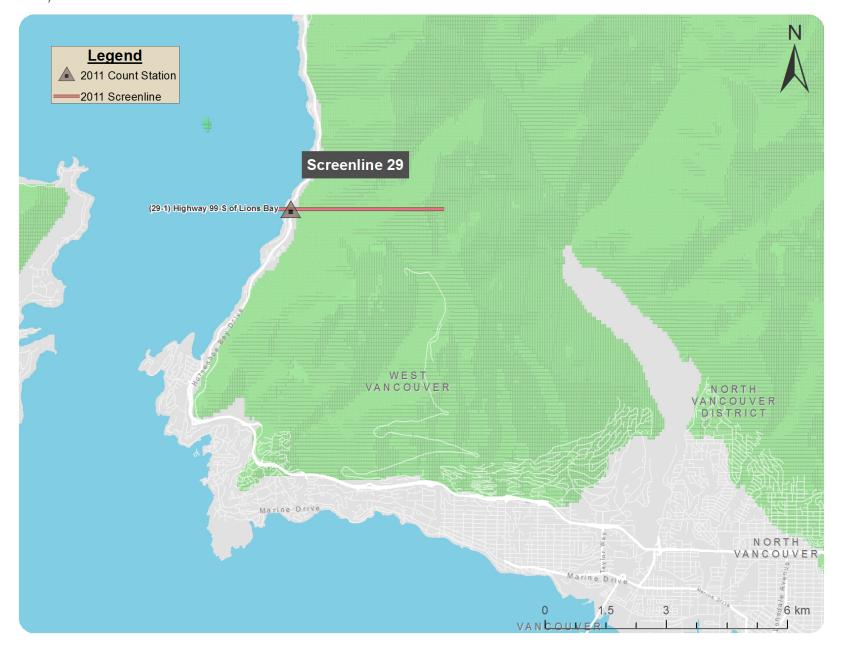


TRANS



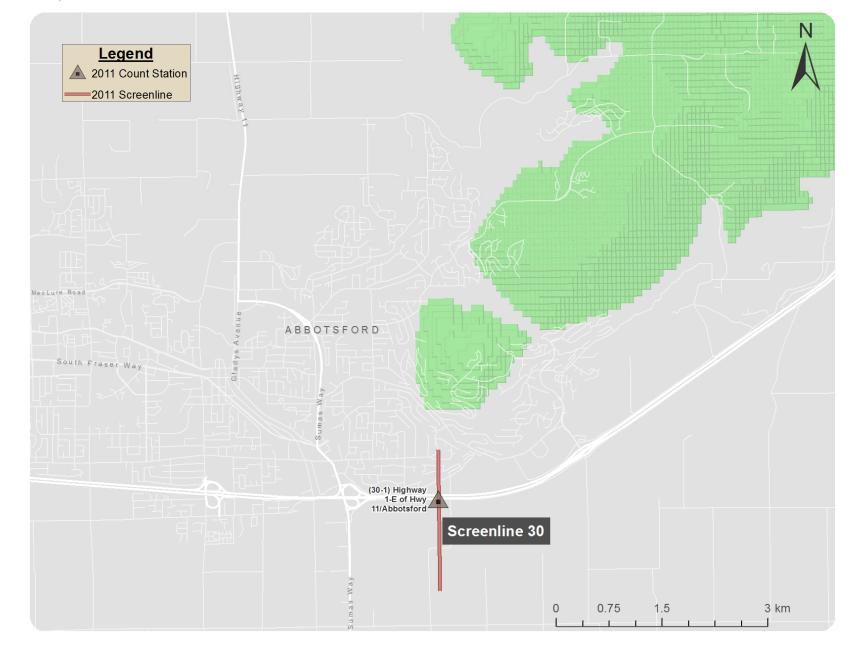


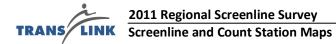






LINK Screenline and Count Station Maps







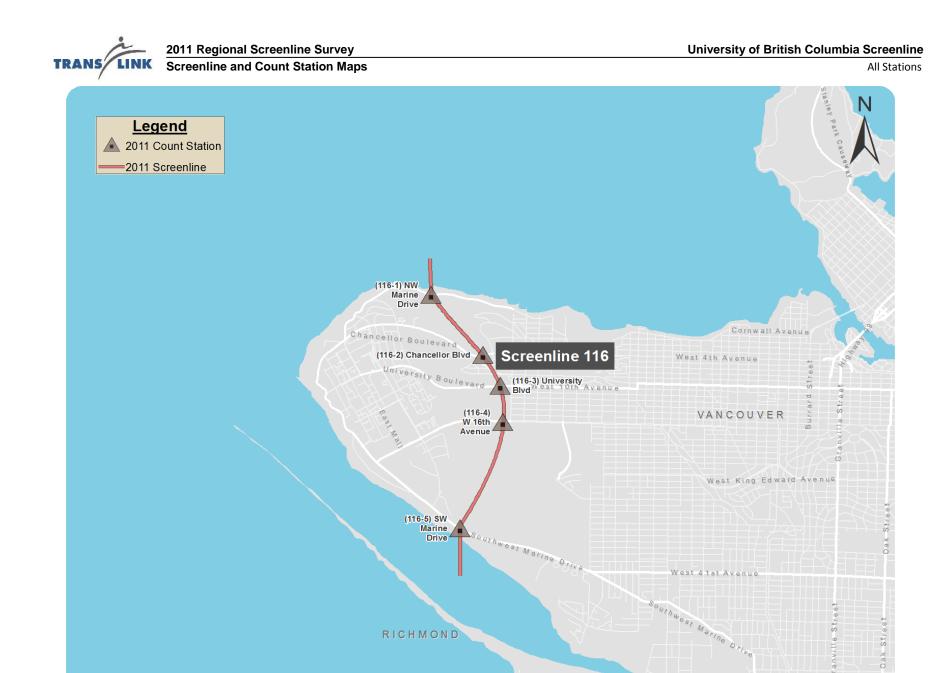


0

1

2

4 km



2

4 km

0